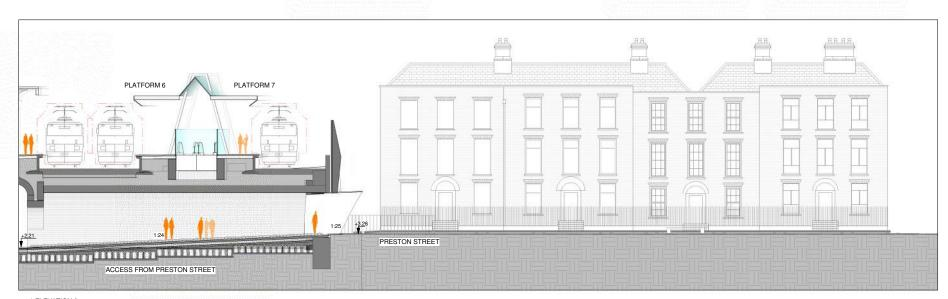


1 | ELEVATION 1 Scale 1:150



2 | ELEVATION 2 Scale 1:150

3 | ELEVATION 3 Scale 1:150

V01	. April 2022 .	PLANNING ISSUE			
REV.	DATE	Description			
Shish Ral (2000). This drawing is confidented and the copyright in it is covered by Irish Ral. This drawing must not be either loaned, copied or otherwise reproduced in whole or in part or used for any purpose without the prior permission of Irish Ral.					

Project Ireland

IDOM

Consultant





LROD RODOLOVAN

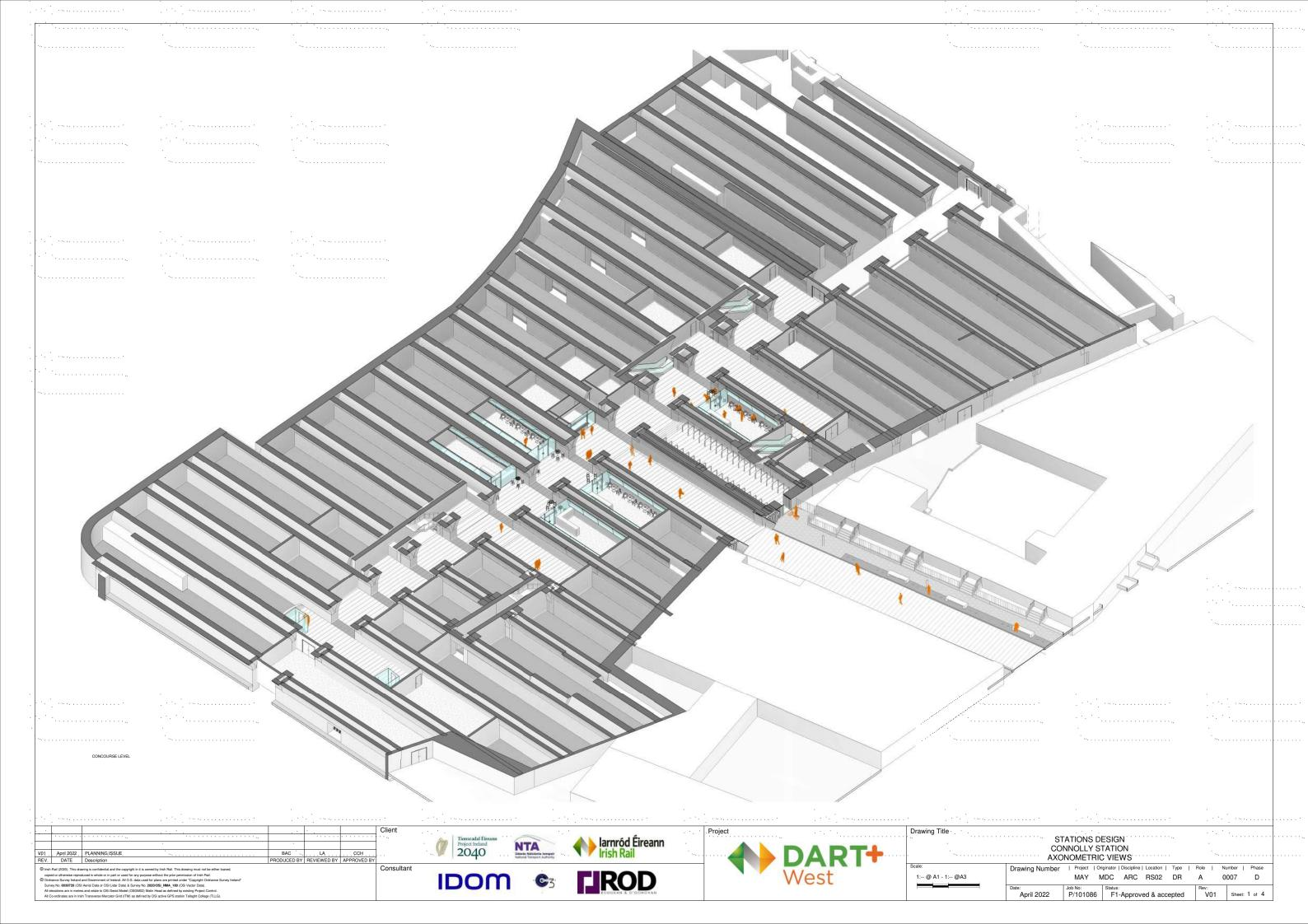


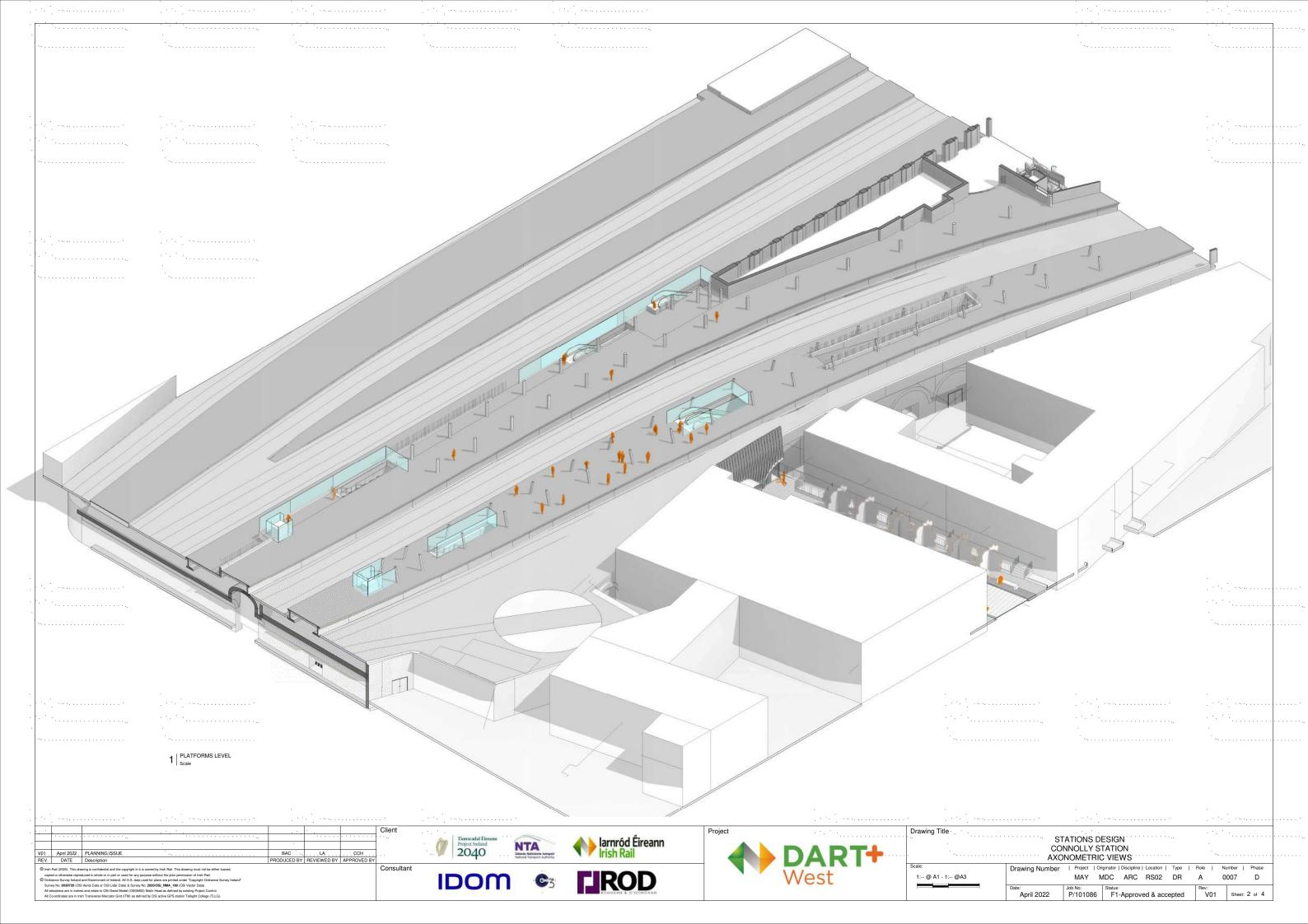
Project		
••••	DART+ West	

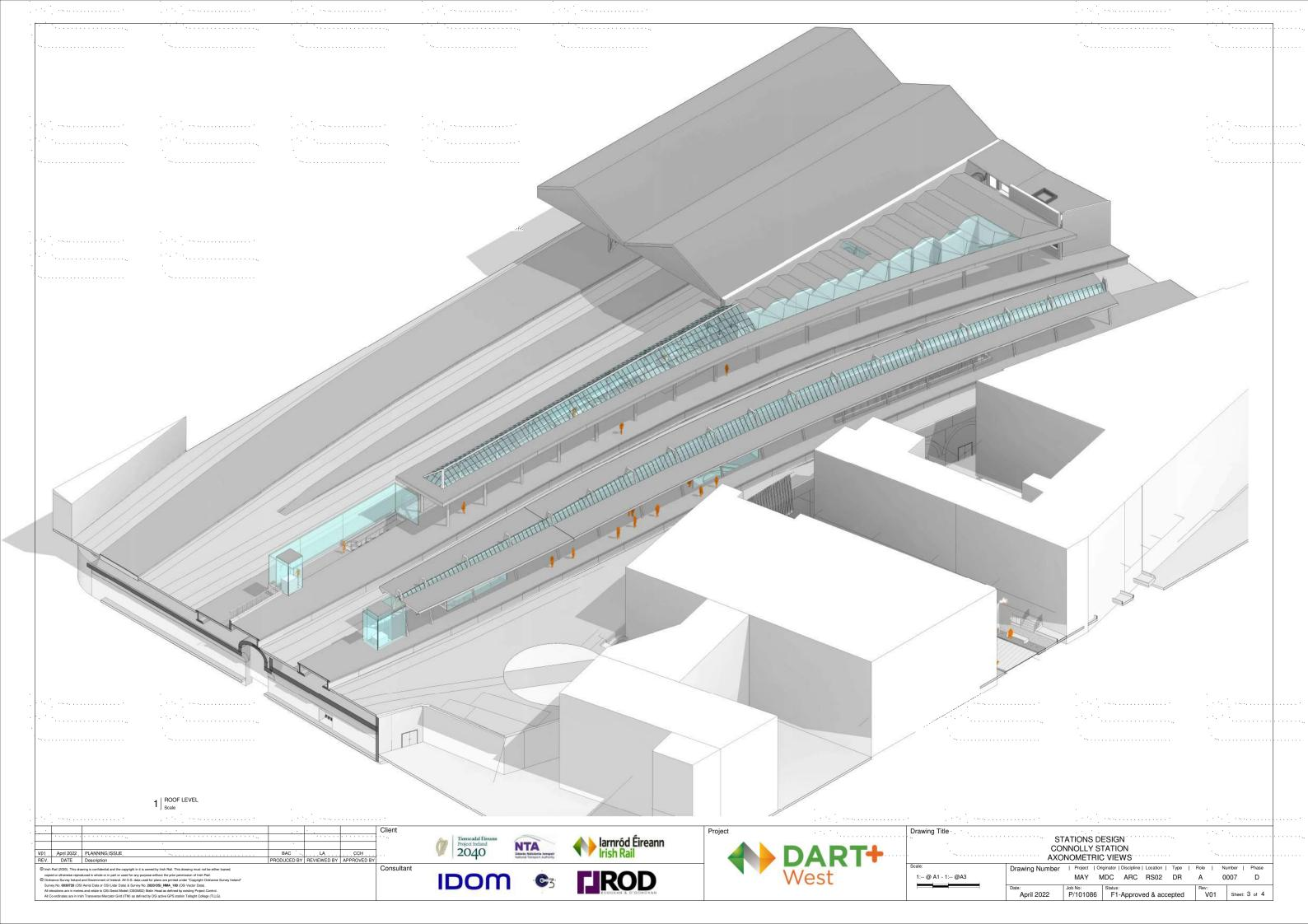
	Drawing Title	4.5, 5.4
•	· · · · · · · · · · · · · · · · · · ·	TATIONS DESIGN
		ONNOLLY STATION
•	***************************************	ELEVATIONS
	Scale: Drawing Numbe	Project   Originator   Discipline   Location   Type   Rol

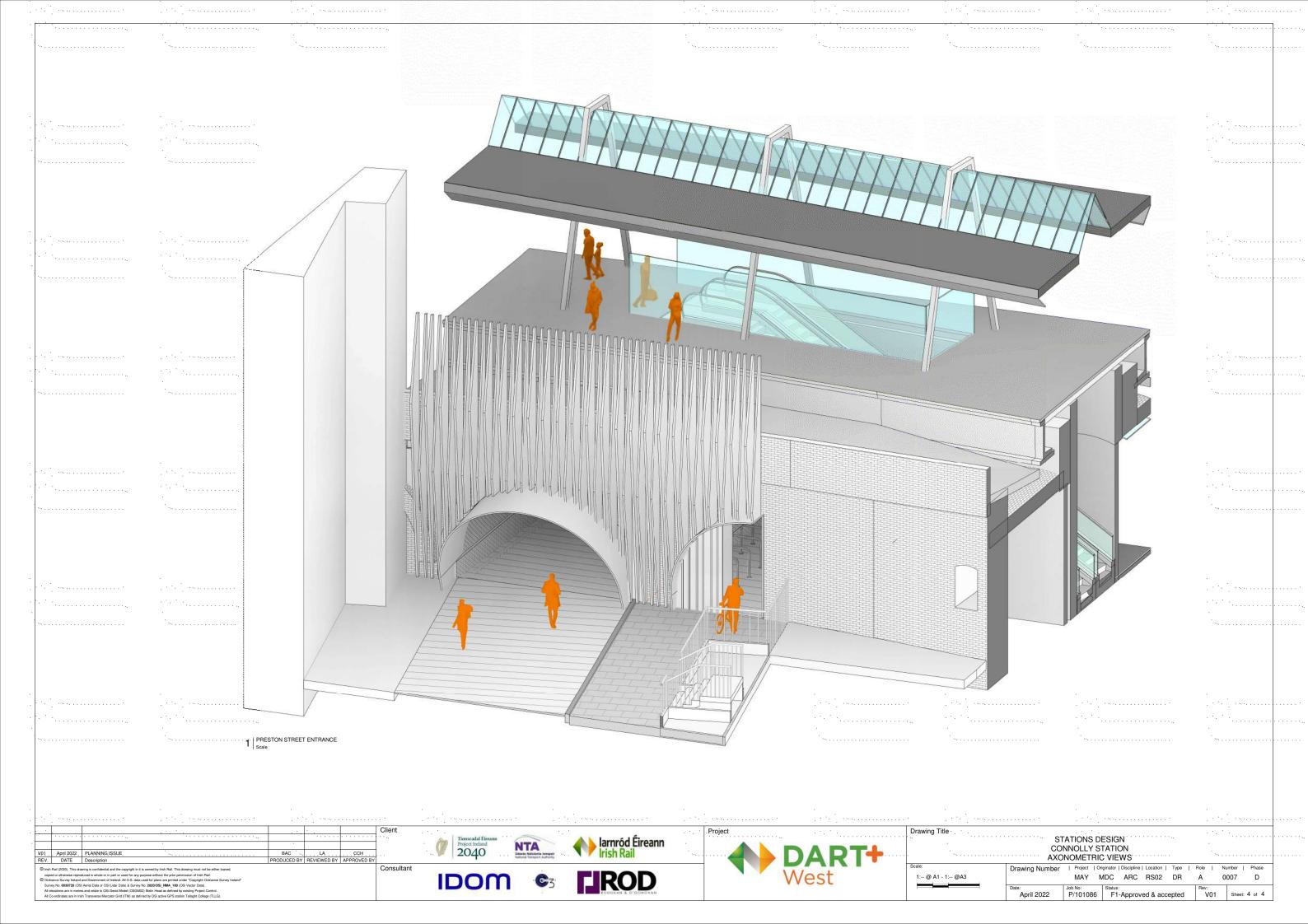
Number | Phase 0006 D 1:150 @ A1 - 1:300 @ A3 MAY MDC ARC RS02 DR | Job No: | Status: | F1-Approved & accepted Rev: V01 April 2022

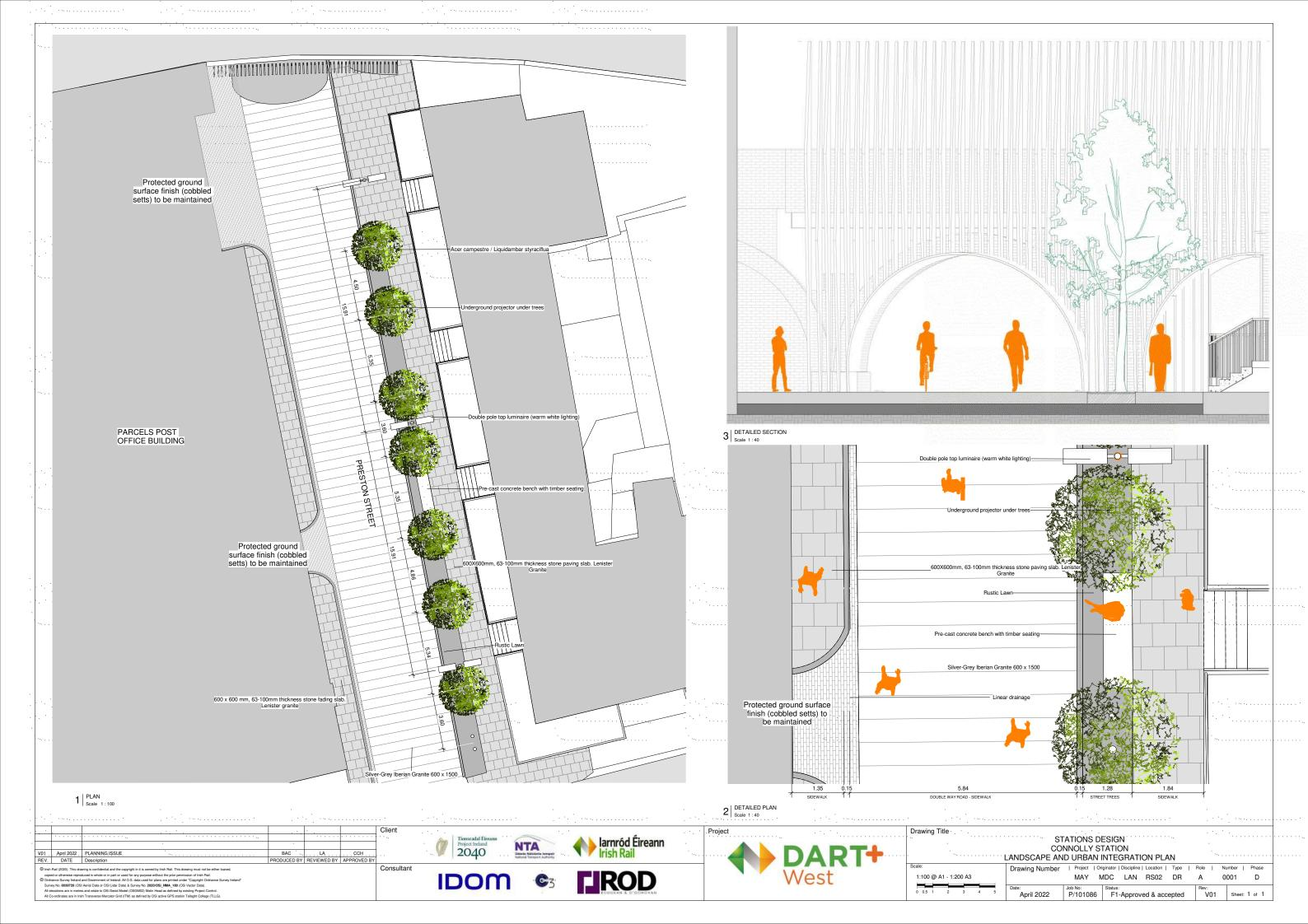
4 | ELEVATION 3. DETAIL Scale

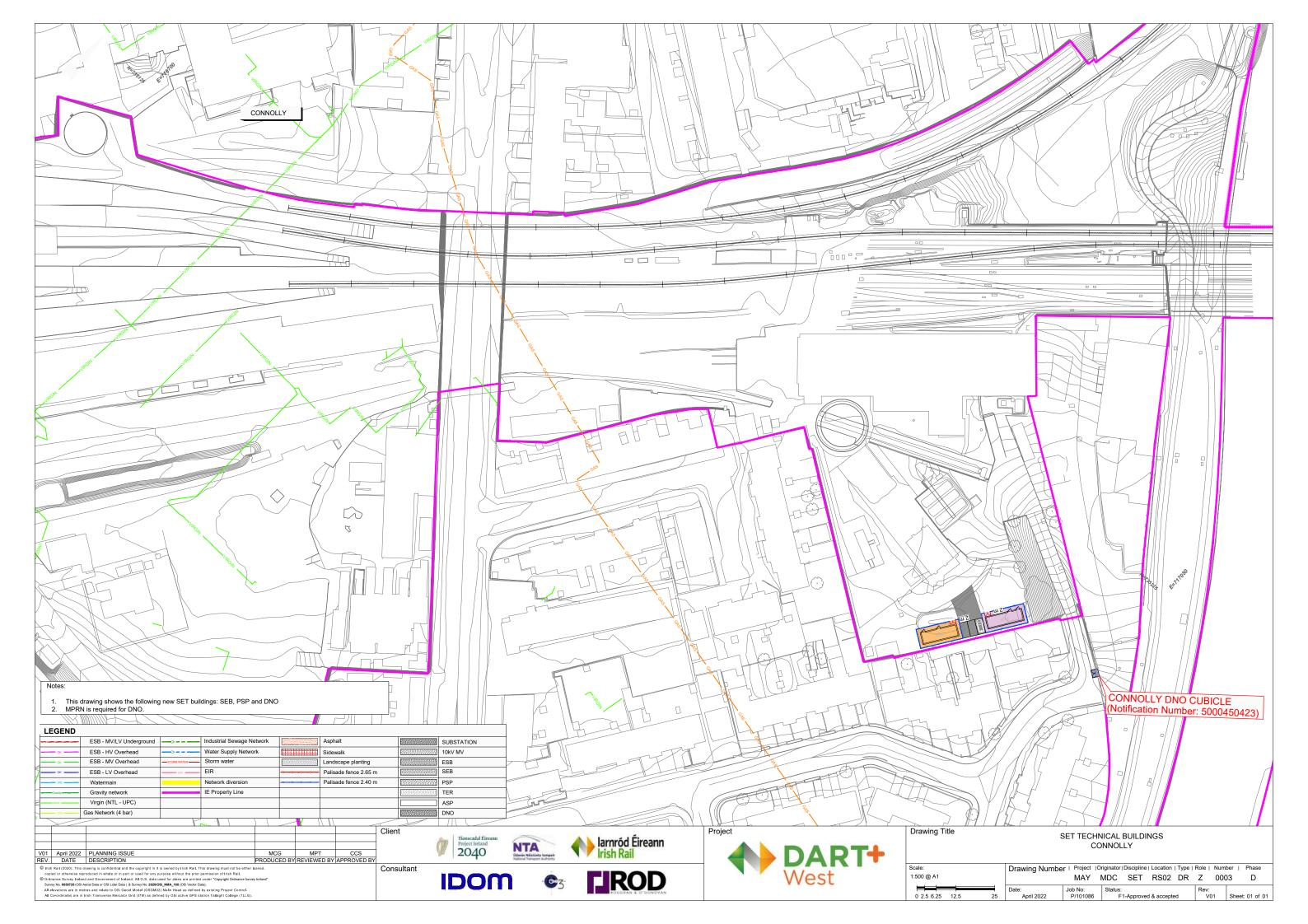


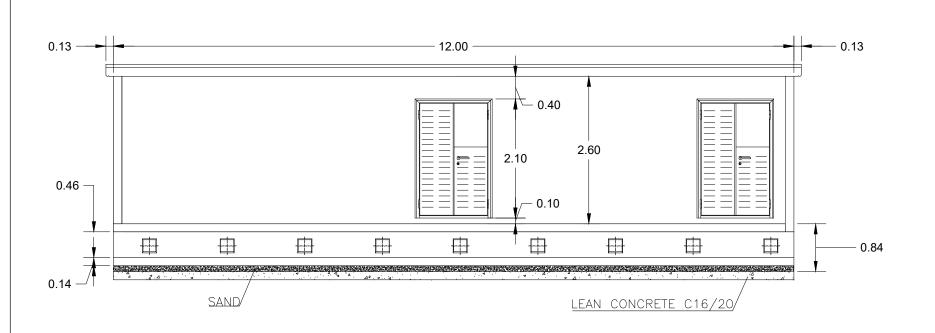


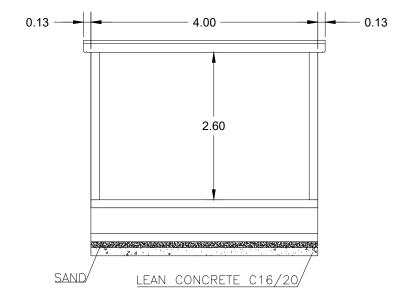




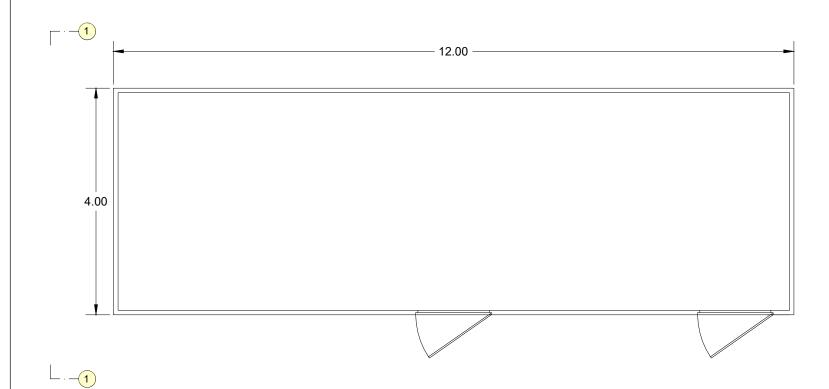








VIEW 1'-1'



Client

## SEB BUILDING

V01 April 2022 PLANNING ISSUE MCG MPT CCS

REV. DATE DESCRIPTION PRODUCED BY REVIEWED BY APPROVED BY

© Irish Rail (2020). This drawing is confidential and the copyright in it is owned by Irish Rail. This drawing must not be either loaned, copied or cohewise reproduced in whole or in part or used for any purpose without the prior permission of Irish Rail.

© Ordinance Survey Ireland and Government of Tetanda, All D.S. data used for plans are printed under "Copyright Ordinance Survey Ireland"

Survey Ireland and Government of Irelanda, All D.S. data used for plans are printed under "Copyright Ordinance Survey Ireland"

All elevations as in relates and relate to OSI Geald Model (OSGMOZ) Malls Here'd Section Irelands, Pulper Control.

All Co-ordinates are in Plant Transverse Mercand Only (This) are ordined by OSI apriler (Pales) College (TILD).

FRONT VIEW

PLANT VIEW

Tionscadal Éireann Project Ireland 2040

IDOM

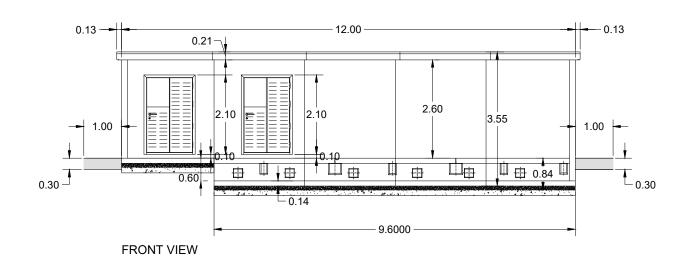


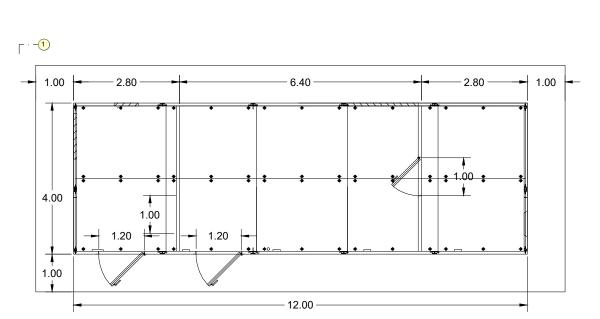


LROD

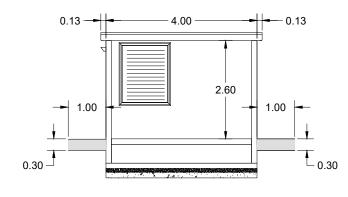


Drawing Title	-		IICAL BUILDII BUILDINGS DI			
Scale:	Drawing Numbe	r   Project  O	iginator   Discipline	Location   Type	Role   Numl	ber   Phase
1:15@ A3		MAY I	MDC SET	RS02 DR	Z 001	0 D
0 0.1875 0.375 0.750	Date: April 2022	Job No: P/101086	Status: F1-Approved	I & accepted	Rev: V01	Sheet: 01 of 02





PSP BUILDING



VIEW 1'-1'



						Client
						00
V01	April 2022	PLANNING ISSUE	MCG	MPT	CCS	
REV.	DATE	DESCRIPTION	PRODUCED BY	REVIEWED BY	APPROVED BY	
© Irish Rail (2020). This drawing is confidential and the copyright in it is owned by Irish Rail. This drawing must not be either loaned,						Consultant
copied or otherwise reproduced in whole or in part or used for any purpose without the prior permission of Irish Rail.						
© Ordnance Survey Ireland and Government of Ireland. All O.S. data used for plans are printed under "Copyright Ordnance Survey Ireland"						
Survey No. 0039720 (OSI Aerial Data or OSI Lidar Data ) & Survey No. 2020/OSi_NMA_180 (OSi Vector Data).						
All elevations are in metres and relate to OSi Geoid Model (OSGM02) Malin Head as defined by existing Project Control.						
All Co-ordinates are in Irish Transverse Mercator Grid (ITM) as defined by OSI active GPS station Tallaght College (TLLG).						
Cit occurrences are in translation and centre city of think on parison of contract of a detail translation of the contract of						



**IDOM** 





[ROD



Drawing Title	SET TECHNICAL BUILDINGS CONNOLLY BUILDINGS DETAIL
Scale:	Drawing Number   Project   Originator   Discipline   Location   Type   Role   Number   Phase
1:100 @ A3	MAY MDC SET RS02 DR Z 0010 D
0.05.405 0.5	Date: Job No: Status: Rev: